# **Iracker** News

## Microwave Telemetry, Inc.

# **Satellite Telemetry Shapes Next Generation of Biologists**

A couple of months ago, a small package arrived in the mail. We were delighted to receive autographed conject of Roine Strandherg's PhD thesis. His thoughtfulnes A couple of months ago, a small package arrived in the mail. We were delighted to receive autographed copies of Roine Strandberg's PhD thesis. His thoughtfulness in wanting to share his success with us and his gratitude for the technical to receive autographed copies of Koine Strandberg's PhD thesis. His thought in wanting to share his success with us and his gratitude for the technical support we grave him touched us. We congratulate him. This led me to wor n wanting to share his success with us and his gratitude for the technical support we gave him touched us. We congratulate him. This led me to wonder how many biologists will launch their careers using satellite telemetry. Dear Customers and Friends, support we gave hum touched us. We congratulate hum. This led me to wondi how many biologists will launch their careers using satellite telemetry. This how many biologists will launch their care from my own phD project in the late "high tech apprenticeship" is a far cry from my own phD project in the late now many biologists will launch their careers using satellite telemetry. Ends "high tech apprenticeship" is a far cry from my own PhD project in the late 70's when PCs were not available: I waded through vast amounts of data. "high tech apprenticeship" is a far cry from my own PhD project in the late 70's when PCs were not available; I waded through vast amounts of data, inputted from punched cards which were then run through an IRM

N'S when PUS were not available; I waded through vast amounts of inputted from punched cards, which were then run through an IBM In this newsletter, we are delighted to spotlight four graduate students: It uus newstetter, we are aeugnea to spotugnt four graauate stuaents two recently graduated and two about to complete their degrees. We asked them to give us an overview of their projects. Specifically, how mainframe computer.

we recently graduated and two about to complete their aegrees. We asked them to give us an overview of their projects. Specifically, how did they use satellite telemetry? We especially wish to thank: Roine Strandberg for his article about tracking rantors from couthern Sweden Libby Mojica for sharing h we especially WISH to MARK: KOME Stranaberg for his article about tracking raptors from southern Sweden, Libby Mojica for sharing her eagle work with us Stoffen Oppel for a aligned into tracking King Fi tracking raptors from southern Sweden, Libby Mojica for snaring ner eagle work with us, Steffen Oppel for a glimpse into tracking King Eiders and last but not least Liber Hower my own daughter, whose passion did they use satellite telemetry? eagle work with us, Steffen Oppel for a glimpse into tracking King Eider and last but not least, Lucy Howey, my own daughter, whose passion for sharks has led her to this path. We wish Roine, Libby, Steffen and for sharks has led her to this path. You inspire us to keen developing Lucy much success in their careers

lor snarks nas lea ner to trus patn. we wisn kolne, Luppy, Steffen and Lucy much success in their careers. You inspire us to keep developing the field of satellite telemetry We would also like to thank Urmas Sellis of the Estonian Eagle Club and Abdullah Aleuhaibany for their article on finding Sellie' stork we would also like to mark UTMas Sells of the Estoman Eagle Cult and Abdullah Alsuhaibany for their article on finding Sellis' stork-an excellent example of international cooperation between research the field of satellite telemetry. and Avanuan Aisunaivary for metr article on finance score an excellent example of international cooperation between research are in Fetonia and Saudi Arabia. We cortainly need more of this un excenent example of international cooperation between researchers in estonia and Saudi Arabia. We certainly need more of this. Perhans we at MTL can assist in locating researchers in other par

ers in Estonia and Saudi Arabia. We certainly need more of trus. Perhaps we at MTI can assist in locating researchers in other parts of the world as we have a diversified customer base remups we at 1911 can assist at weating researchers of the world as we have a diversified customer base. This newsletter also publicizes our MTI Bird and Fish Tracking This newsletter also publicizes our MITI Bird and Fisn Irackir. Conference taking place March 24-March 27, 2009 in Ellicott City, Maryland. We already have quite a few attendees City, Maryland. We already have you all Check our website committed but we home to see you all Check our website

Cuy, Mul Mulu. We allow more quite a few aller website committed but we hope to see you all. Check our website We thank you for the last counter wars and look a we mank you for the opportunity to serve you, our customers, over the last seventeen years and look forward to many more years together. for full details.

We wish you happiness, health and joy in 2009. to many more years together.

Paul and the staff at MTI sincerely,









Above Roine Strandberg, Libby Mojica, Steffen Oppel and Lucy Howey

Tracking Raptors Page 2

Eagle Migration Page 3

Movement of King Eiders Page 4

Blue Shark Research Page 5

#### Microwave Telemetry, Inc.

8835 Columbia 100 Parkway Suites K & L Columbia, Maryland 21045 USA

Phone 410.715.5292

Fax 410.715.5295

Email microwt@aol.com

www.microwavetelemetry.com

## Adaptive Migration Strategies of Raptors Tracked from Southern Sweden

Roine Strandberg started his Master's degree in 2002 under the direction of Professor Thomas Alerstam of Lund University, Sweden; Roine studied the migration of birds and conducted fieldwork in the wetlands of Kristianstad in southernmost Sweden where he lives. The studies of Osprey passing the lake Hammarsjön in the centre of the wetlands evolved into a PhD project involving the tracking of raptors. Roine has just completed his PhD.



In May 2003, I started my work with satellite telemetry at the Grimsö Research Area in southcentral Sweden together with Mikael Hake and under the supervision of Thomas Alerstam. This was one year before we obtained funding for a PhD project at Lund University, Sweden. During



Adult male Marsh Harrier at Kristianstad, Sweden in June 2006. This bird was tracked during two years and visited Ngolfagnick, Senegal in November 2006.

distance migrating raptors; Osprey Pandion haliaetus, Western Honey Buzzard Pernis apivorus (both species tracked by the raptor migration group in Lund since 1995 and 1997, respectively), Western Marsh Harrier Circus aeruginosus and Eurasian Hobby Falco subbuteo.

The aim of the project was to address questions about how raptors adapt to the fluctuating environments during the transition seasons (the migration) between breeding and wintering. The migration is highly affected by the local prey abundance, the foraging strategies, weather conditions and landscape patterns along the migration routes as well as the navigation and orientation mechanisms and cues that the birds use.

The development of satellite-based radio transmitters has contributed enormously to the advancement of the migration research field, and much of what were only qualified guesses two decades ago, now either have been proven or rejected with the

aid of the ever expanding data sets from satellite tracking.

Interesting findings in my studies were how raptors can mix foraging and active migration during their travels. A strategy of fly-and-forage migration is favourable for birds that hunt on the wing, capable of combining foraging with long distance travel. Fly-and-forage migration is, for example, favourable for Ospreys in Europe because benefits (energy intake) more than outweigh costs (reduced flight time) passing through the landscape with abundant fishing opportunities in the many lakes, rivers and fish ponds. With a combination of field studies and tracking with the GPS equipped

this first season we attached transmitters to the short-distance migrant Common (or Eurasian) Buzzard Buteo buteo as we wanted to compare their migration strategies with other longdistance migrants. Hence, during the further studies as a PhD student I tracked four longtransmitters, we could detect and explore this fascinating behavior in great detail.

I had the good fortune to visit two of our transmitter birds in tropical Africa, both with amazing life-histories partly revealed by the satellite tracking. One of them was an adult male Osprey carrying a 45g GPS equipped transmitter which he was provided with in July 2006. Together with photographer Patrik Olofsson, I travelled to Saint Louis, northwestern Senegal in November 2006 to try to track down the male Osprey at his wintering site in the outskirts of the city. With newly received positions it took us no more than a 15 minute drive from the hotel at the Atlantic coast to locate the bird perched on a branch in the shallow water. The bird spent most of its time the last two winters in an area of

only a few hectares at this coastal lagoon, and arrived again to the area the 6th of October this autumn.



The other bird we visited in Senegal was

Adult male Osprey handled by René Dekkers at Grimsö, Sweden in July 2006. This male was visited at Saint Louis, Senegal in November 2006.

an adult male Marsh Harrier making a postmigratory stopover some kilometers south of Thies, not far from Dakar. This bird was a little harder to locate as it did not have a GPS equipped transmitter. Nevertheless, we managed to find the bird in a small-scale cultivated valley together with twenty other harriers which had a communal night roost in the area. We had truly fantastic moments meeting these two birds in their winter quarters!

I defended my thesis "Migration strategies of

raptors – spatio-temporal adaptations and constraints in travelling and foraging" on the 24th of September 2008 during a public dissertation with Professor Martin Wikelski as my opponent. Despite the tricky, questions I was awarded a PhD some hours later.

As a new graduate you need plans for the future to keep your research going. The most important and challenging goal for my future studies of raptor migration will be to track juveniles from their first naïve journeys until they are migrating as experienced adults. This would give a better understanding of the relative importance of genetics versus learning for the birds' migration patterns and strategies.



Map showing the male Marsh Harriers' migration routes from Sweden to Senegal. The red track represents spring migration.

## Identifying Important Areas for Bald Eagles Using Satellite Telemetry

Libby Mojica recently received her Master's degree from the Warnell School of Forestry and Natural Resources at the University of Georgia. She is currently working as a raptor biologist at the Center for Conservation Biology at the College of William and Mary in Virginia. Her research interests include using satellite telemetry to investigate bird migration, communal roosting, and contaminant exposure.



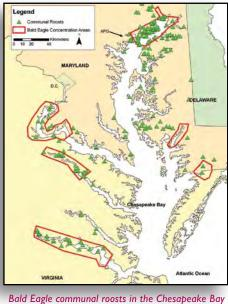
I was lucky enough to land a job working with satellite telemetry after graduating from Trinity University with an undergraduate degree in biology. As an avian biologist for the Florida Fish and Wildlife Conservation Commission (FWC), I worked with several raptor species using radio and satellite telemetry. One of our research projects involved attaching 95g PTT-100s to nestling Bald Eagles in Florida with a backpack harness. From 1997-2001, our team tagged 70 eagles with PTTs we hoped would last until the eagles sexually matured at age 5. The study focused initially on survival rates of these tagged nestlings but we



quickly realized the location data could answer other critical research questions.

After the Argos data collection was complete, I started my master's degree at the Warnell School of Forestry and Natural Resources at the University of Georgia with a graduate assistantship funded by FWC. With the large sample size of birds, I decided to group the data from all the eagles to look at broad movement trends. After the eagles dispersed from their natal area, they migrated north traveling along the Appalachian Mountains or the Atlantic Coast for distances ranging 300-4,000 km from Florida. I noticed that certain areas along the

Migration routes and important use areas used by Florida sub-adult Bald Eagles (n = 54) in eastern North America, 1997-2004.



Bald Eagle communal roosts in the Chesapeake Bay identified using GPS locations, 2007-2008.

migration path seemed to be important hot spots where multiple birds congregated for weeks or months. Using a clustering program, I was able to identify and quantify the significance of 151 important use areas (IUA) for Bald Eagles.

Eagle management in the United States has historically focused on the breeders of the species mainly through nest protection and productivity monitoring. This management practice has proved highly successful; however, it doesn't address the management needs of the non-breeding (immature) segment of the Bald Eagle population. Ensuring the fitness and survival of immature eagles to breeding age is key to the continued success of the species. Identification of these IUAs initiated state and local groups to begin conservation of shoreline habitat for non-breeding eagles. Locating IUAs for this long-distance migrant would not have been possible

without the use of satellite telemetry.

In my postgraduation job at the Center for Conservation Biology, I'm continuing to refine these IUAs with more accurate data from GPS PTTs fitted on a new group of Bald Eagles. We are



Libby holding an eagle fitted with a GPS PTT

exploring the dynamics of IUAs (locally known as eagle concentration areas) with 70g GPS PTTs on 64 eagles using the waters of the Chesapeake Bay, USA. The Chesapeake Bay is strategically located midway along the Atlantic Coast and as such is a convergence zone for eagles from the southeast US population and the northeast US and eastern Canadian populations attracted to the Bay's abundant prey. The seasonal fluctuation of prey availability (fish spawning, migrating ducks, carrion) is reflected in the movement patterns of migrant eagles into the Bay as well as movement within the Bay by the resident eagle population.

Bald Eagles are a highly gregarious species, especially among the immature eagles and adults during non-breeding months. Eagles commonly congregate in communal roosts, a behavior thought to facilitate information exchange on the locations of variable prey resources. Roosts can be occupied for only a few weeks a year if prey is periodically available, or occupied year-round if prey resources are stable. Using the 2D GPS PTT

software, we are collecting 16 GPS locations each day and 1 additional location at midnight. The midnight location has facilitated the identification of 175 communal roosts in the Chesapeake Bay. We are currently investigating this matrix of communal roosts and how fluctuations in roost occupancy will affect future management of eagle roosts.

hoto by Libby Mojica

## **Tracking Movements of King Eiders in** the Bering Sea

Steffen Oppel is hoping to graduate this December with a PhD from the University of Alaska where he is working under Dr. Abby Powell. Steffen's interest in conservation led to this project on King Eider populations which had declined, and about which little was known about their ecology. Steffen will be working with Abby for another half year as a post-doc until he hopefully finds an interesting job in the field of ecology/conservation biology somewhere in the world.



The Bering Sea is a wild place, and not many bird watchers venture out into this stormy place. The distribution and movements of birds in the Bering Sea is therefore poorly understood, especially during winter when ice covers most of the northern Bering Sea. Despite the harsh conditions, it is used by many birds during winter as the very rich marine fauna offers sufficient food for large numbers of birds. But where exactly sea birds occur, and from which breeding areas they migrate into the Bering Sea, was largely unknown until the advent of satellite telemetry.

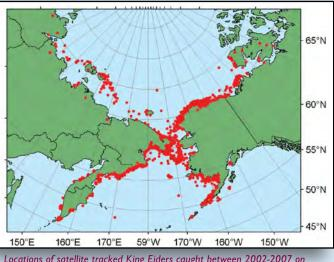
King Eiders (Somateria spectabilis)

are sea ducks that breed in the Arctic and spend most of the year in cold northern oceans. They dive up to 60 m deep to gather food at the bottom of the sea. Because of their marine lifestyle it has been very Male King Eider with implanted satellite transmitter. challenging to track

their annual migrations. Since 2002 my colleagues

and I have equipped 150 King Eiders in northern Alaska with satellite transmitters and we have discovered interesting aspects of their migrations and movements at sea.

Most adult King Eiders migrate from breeding grounds in Alaska to the Chukotka Peninsula, the easternmost part of Siberia, to molt their flight feathers. In late summer and early fall King Eiders use the abundant food resources around the peninsula to forage while growing new feathers. Some birds stay around Chukotka throughout the winter, despite darkness, freezing temperatures, and sea ice covering most of the ocean. Some King Eiders migrate south along the Russian coast to winter along the Kamchatka Peninsula, and others migrate southeast to winter in Bristol Bay, Alaska. During the long winter in the Bering Sea some birds remain stationary at a single location, whereas other birds fly long distances back and forth between different sites. Individual ducks show individual behavior patterns but we still understand very little about the causes for this variation.



Locations of satellite tracked King Eiders caught between 2002-2007 on breeding grounds in northern Alaska

4

King Eiders form pair bonds during the winter and migrate in pairs during spring to return to breeding grounds. While females return to the same breeding site year after year, males follow the female they acquired during the winter to the breeding site of her choice. Because birds from a vast geographic breeding region congregate at winter sites, males can travel halfway around the globe in a single year! Some of the males that we captured in Alaska in one spring migrated to central Siberia in the following spring – 5000 km west of where they had

been the year before! Other males migrated to the central Canadian Arctic – 3000 km east of where they were the previous year. King Eiders from half their global breeding range, from 110°E to 110°W, meet at various places in the Bering Sea in winter. The wintering, molting, and staging areas in the Bering and Chukchi Seas are therefore important for a large proportion of the world population of King Eiders.

The eastern Chukchi Sea is especially important during spring migration. The area between Point Barrow and Point Thompson along the Alaskan coast is used by every single King Eider migrating to breeding grounds in western North America. Even more surprising, some King Eiders migrating to Siberia fly a detour of several hundred kilometers to forage in the eastern Chukchi Sea during spring migration. From the results of our satellite tracked birds we estimate that more than half a million eiders congregate in the eastern Chukchi Sea in May each year. The eider staging area is very close to areas currently explored for offshore oil development, and an accidental oil

spill in this region could have catastrophic consequences for eiders.

Because it is expensive to track birds with satellite transmitters we have developed a new technique that allows us to



King Eider pair on breeding grounds in Alaska

determine where King Eiders that we observe on breeding grounds spent the previous winter. King Eiders grow head feathers in winter, and by plucking a head feather from birds captured on breeding grounds we can now assign these birds to a region in the Bering Sea where they grew that feather using a technique called stable isotope analysis. We initially collected feathers from birds equipped with satellite transmitters, and found that feathers from birds wintering in different regions in the Bering Sea had a different isotopic composition. This technique can now be applied to a large number of birds at a relatively low cost.

More information about this project, including maps and locations of birds currently flying around with an active transmitter, can be found at: http://mercury.bio.uaf.edu/kingeider

## Migratory Pattern and Environmental Preference of the Blue Shark

Lucy Howey is pursuing her Master's degree at Nova Southeastern University's Oceanographic Center and Guy Harvey Research Institute (GHRI) (Fort Lauderdale, Florida) where she works under the direction of Dr. Mahmood Shivji and Dr. Brad Wetherbee (University of Rhode Island) researching patterns of habitat utilization and migration in blue sharks (Prionace glauca). The GHRI integrates genetics and field approaches to study the biology and conservation of marine fishes, with a focus on sharks, rays, billfishes and coral reef fishes. Lucy hopes to continue this blue shark research after she graduates later this year.



The blue shark (*Prionace glauca*) is a circumglobal, epipelagic and highly migratory species. It makes up a substantial portion of the shark bycatch in the international swordfish and tuna fisheries, and its fins comprise by far the highest proportion by species in the international shark fin trade. This high level of exploitation makes the blue shark an important species on which to focus our research. Due to the tags' numerous performance advantages, the GHRI has chosen to use Microwave Telemetry satellite tags to study the migratory movements of this wide ranging species.



Lucy and Mahmood attaching X-Tag to blue shark.

Atlantic blue sharks make expansive yearly migrations, the details of which are poorly understood despite substantial conventional tagging efforts (over 100,000 tagged over the last 40 years). The advantage of using satellite telemetry on blue sharks is the continuous, long-term record of movement and the fine scale information about habitat preferences, which is lost with conventional tagging. Every summer blue shark populations, mostly males, spend several months on the continental shelf of New England, which is where we have focused our



Mahmood (left), Lucy and Brad releasing a tagged blue shark.

tagging efforts. In the summer of 2007, we deployed 23 standard PTT-100's and X-Tags to 21 male and 2 female blue sharks. In addition to tagging blue sharks we also tagged several shortfin mako sharks for a project we have recently started. Our results were quite interesting. We found that the blue sharks stayed on the shallow (approximately 60 meters depth) continental shelf where they exhibited shallow diving behavior, with their mean depth being only 7 meters. The sharks spent 80% of their time in waters less than 20 meters, until October when the sharks traveled off the shelf in a general southeasterly direction toward warmer waters. Several sharks traveled to the Bermuda area and one male blue shark traveled to Puerto Rico in six months, a linear distance of almost 2500 km! In addition to our successful blue shark tracks the X-Tag carried by one of the mako sharks popped up and started transmitting from the Bahamas. The subadult female mako had

traveled a distance of almost 2000 km in four months!

Our tracks from 2007 have provided us with important information on short-term blue shark behavior, showing that they prefer shallow waters and only infrequently dive



Female blue shark with archival pop-up tag before release. Note mating scars on the dorsal fin.

through the thermocline when on the continental shelf. We also gathered important long-term migratory data, as we found that male blue sharks leave the continental shelf moving in a southeasterly direction in the fall following a general southern heading to warmer Caribbean waters and apparently return north to the New England continental shelf early the next summer. We have continued our tagging efforts in the summer of 2008, with six more, long-term duration tags (6-12 month scheduled pop-offs) deployed on male blue sharks and one on a shortfin mako, and are hopeful for a successful 12-month reporting tag!



Tagging and pop off loctions of blue shark and short fin mako shark released in the fall of 2007.

## **International Cooperation through Satellite Telemetry**

#### Urmas Sellis

The Estonian Eagle Club was formed almost 20 years ago. Our goal has always been a better and brighter future for the eagles and black storks of Estonia.

In 2005, we began to use Solar Argos/GPS transmitters in our greater spotted eagle and black stork research to determine their home range and preferences for foraging areas, migration routes and

wintering grounds. Over a period of four years we have equipped 24 adult greater spotted eagles, ospreys and black storks with PTTs. This year we put backpacks on six juvenile birds (in 2006, we outfitted one young osprey). The death rate of young birds is

high. Of the seven young birds with backpacks, six perished

before reaching their wintering

Shobrack examines Priidupoeg

grounds. Only one young bird is still in migration! After consideration, we concluded that there are no visible signs the weight of the backpacks inhibit the stork's everyday life.

We have managed to locate all of our fallen young birds' transmitters. Two years ago we had to travel from Estonia to the Sudan in order to find our spotted eagle transmitter. We acquired valuable information about the migration route and our presence served to generate interest in the local communities. We also learned more about what actually caused the bird's death. But retrieving transmitters is not always so simple.

For example, this year we equipped young black storks with PTTs to find out whether the migration routes of the adult birds and their offspring were the same, and how the young birds live before they start to nest. Adult birds from one nest (the male Priidu and female Piia) carried PTTs from the prior year. A PTT was given to one of their three nestlings (Priidupoeg-"Son of Priidu").

> In early August, Piia migrated, but the transmission points

of the male bird, Priidu,

originated from a single

place-he was entangled in

twine from a hay bale. Without

the transmitter's data he would

have remained there! Since no

one had brought the chicks

anything to eat, they began



Priidupoeg (far right) with his siblings.

Priidupoeg flew to Lithuania where he stayed three weeks, and found an excellent feeding place. He traveled south to the Bosphorus Strait and then in a southeastern direction toward the northeast corner of the Mediterranean.

their migrations.

On September 28th, Priidupoeg's path drifted too far east, about 300 km east of his fellow species members, before he found a southern direction. He made it to Saudi Arabia on the banks of the Red Sea and turned southeast along the shoreline. This wrong turn carried him into the desert. He weakened after 500 km and landed on October

6th in the village of Yanbu-al-Nakhali. We did not receive additional data transmissions, so we assumed he had perished. Traveling to Saudi Arabia was complicated—acquiring a visa and other formalities would consume too much time.

On the 8th of October, it became clear that all was not well concerning Priidupoeg. By the next day, Cathy at MTI had given us a contact in Saudi

Arabia, Abdullah Alsuhaibany, who volunteered to look for Priidupoeg even though he was located 350 km away!

This is Abdullah's account:

On the evening of the 9th of October I found emails from people I have never heard of before asking if I know of anybody who can help find a Black Stork with PTT on its back. Dr. Urmas Sellis, from the Estonian Ornithological Society, mentioned that the bird didn't move from the last location since the 6th of October. I am

an ornithologist and conservationist, I understand the importance of such a project for an endangered species.

I decided to go there ASAP. It is only 350 km from Jeddah where I live. From the satellite photos that Urmas sent me, it looked like smooth driving and was close to a village named Yanbu Al-Nakhal. I went to see my friend Dr. Mohammed Shobrak (well known ornithologist in our region). He was attending a relative's wedding. I informed him about the poor stork and he insisted on joining me. We left at 2:00am and arrived at the bird's last location about 5:40 (no time to camp or sleep). It was still dark, but soon the sun rose and we were able to search for the bird. Fortunately, Mohammed had a GPS with him but less than 20 meters from the location, the GPS went off due to low battery! Not long after, the farmer Jammal showed up and we asked him about a black bird with a transmitter on its back. He showed us the body on the sand and brought us the transmitter.

"The bird was very weak, and I caught it without any resistance on the 7th of October about 13:00", the farmer said. He added also, "I gave it water and food but it didn't eat or drink, it died that same day". Then he removed the transmitter and kept it with him. The PTT is




ammal, the farmer, with recovered PTT.

now on its way to Urmas. I wished that we had found the poor young stork alive, so that we could help him to continue his journey south, but there is nothing we can do when nature interferes.

I noticed how much time Urmas and his colleagues spent searching for someone who could help the bird. I wish that we could develop such contacts with scientists from all over the world to assist each other: "Science Without Borders".

This is an example of how it is possible to accomplish what may first appear impossible. The use of transmitters is clearly more productive if there are colleagues present along the migration route, who are ready to act when necessary.

Our sincere thanks to Jammal, Abdullah, and Mohammed!





6

## Challenge '08

Following up on the success of Challenge '06, a new challenge for 2008 was posed for the Red and Blue teams at MTI. Unlike Challenge '06, this year the teams were very short on time, due to production volumes. This led to a simpler challenge, based on the

hardware from the previous challenge and no more than one 1-hour team meeting per week.

This year's challenge required that the teams formulate a way to use a mobile robot to catch

"fish" from a "pond" and transfer them to a "basket." No actual fish were harmed for this project, despite a brief visit from someone representing himself as the "Gorton's Fisherman" (the trademark of an American frozen food company specializing in fish sticks.)

Extra points would be available for the robot acting autonomously, and for catching "swimming" fish. There were also size limitations on the fish, and the "nond" could be stocked



The fishing hole.

"basket." The fishing expedition could not take more than 20 minutes to complete.

In both cases, the teams opted for radiocontrolled robots, since the time to develop their robots was extremely limited. The magnitude



The Blue team robot in action.

and release" fishing. Fish with metallic parts were selected to be caught with magnets. In

#### Personal Note from Joan:

The magnitude and complexity of autonomous programming precluded that option due to time constraints. Both teams independently decided to use similar schemes for their "catch



Winning team (clockwise): Diane, Bonnie, Lyn, Austin, Kevin and Ted (captain).

and the "pond" could be stocked with no more

than 10 fish; fish were not to exceed 6 inches in length or 2 inches in width or height.

One point would be awarded for each stationary fish caught, two points for each "swimming" fish caught and an additional point for successfully placing the fish in the one case, the "fish" were rubber fishing lures with steel hooks, in the other, magnetic aquarium fish. In order to release the caught fish, both teams used a line run through an outer tube, retracting the line into the tube to push the fish off the magnetic hook.

The initial portion of the competition was a PowerPoint presentation to the judges and audience. This presentation was to be scored on creativity, ingenuity and the presentation itself, which was limited to no more than 15 minutes.

> The Red team led off with their presentation, outlining their thinking in defining and then proposing solutions for the problem at hand. The Blue



Christopher (Red Team), as the Gorton' Fisherman, takes their robot fishing.

hand. The Blue team followed: it became immediately apparent that the Blue team had figured a way of "moving" their fish by using a pump in their pond.

All were anxious to see how well the actual robots would perform.

We moved to the "pond" and each team took turns to transfer their fish from one pond to the other. Amidst cheers and jeers, while each team played fishing songs in the background, all of the fish were caught!



dventure Day at the National Aquarium.

Baltimore and lunch at the Inner Harbor.

Everyone had fun and hope to come back in 2 years for Challenge '10. Judging by the great feedback we got from our

readers for Challenge '06, we'll make sure to share our next challenge with you.



Judges for Challenge '08: Jonathan, Kathy and Joan.

I'm always happy to have an excuse to spend some time at MTI. An event like this gives me a chance to put my engineering hat on for a little while and think like an engineer rather than a software geek. Chris and Paul are both very creative, and find ways to foster creativity in the people around them; this is one of the ways they achieve this, and share the experience with other people around them, like their web developer and graphic designer, bankers and insurance people. We all have a great time. I can't wait for the holiday party in December!



Award presentation: Paul, Ted and Tom.

judges debated, more food from the picnic was consumed. The judges were unanimous: The Blue team was the winner! They really enjoyed their prize: a day at the National Aquarium in

7

## MTI Bird and Fish Tracking Conference

#### **Conference Objective**

To promote an exchange of scientific information among scientists using satellite telemetry all over the world.

#### Date

Conference Sessions March 24, 2009 through March 27, 2009 to be held at the Turf Valley Resort and Spa in Ellicott City, Maryland.

There will be three tracks for the conference: Bird Tracking, Fish Tracking and Technical Conference. The Technical Conference sessions are intended to cover common aspects for both of the other sessions.

Tuesday and Wednesday will feature bird tracking papers, while Friday will feature fish tracking papers and a round table discussion. We will overlap both groups on Thursday morning for the technical presentations pertaining to both bird and fish tracking, to the Argos system and to the new products being released then.

### **Call for Papers**

Abstracts are being accepted for presentations describing the use of our PTTs in bird and fish tracking. The deadline for abstracts is January 31, 2009.

#### Scholarship for Two Students

In keeping with our ideal of promoting satellite telemetry for the next generation of scientists, we would like to sponsor two students to attend the conference by providing for their food and lodging. Please see our website for details and application; selection will be made by a committee. Students are to provide their own transportation.

#### **Registration Information**

All conference attendees, including speakers, are required to register. Registration entitles attendees to all sessions, a copy of the conference proceedings and admission to the welcome dinner reception on Tuesday evening. There will be hosted breakfast and lunch each day.

There is a \$25 fee for registration payable in U.S. dollars (cash or personal check) at conference check in. Use our convenient on-line form to register.

#### Accommodations

The conference will be held at the Turf Valley Resort and Spa in Ellicott City, Maryland. A block of Traditional style rooms has been reserved for conference attendees at a rate of \$131 per night. Additional room types and rates are shown for comparison.

Guest room rates have been confirmed as follows:

Room	Rate
Traditional 1 Queen Size Bed	\$131.00
Traditional 2 Full Size Beds	\$131.00
Deluxe	\$147.00
Junior Suites	\$168.00
1 Bedroom Suites	\$215.00

Make your reservations by calling 888-833-8873 and use the **conference group code 27M4OK** to receive your special rate. Allocation is on a first come first served basis. **The deadline is February 21, 2009** to make your discounted reservations. Attendees must identify themselves with the Microwave Telemetry name to receive the group guest room rate.

Complimentary Shuttle Service to and from Baltimore Washington International Airport will be available from Turf Valley Resort with advance reservations. Call 888-833-8873 for more information or email them from their website www.turfvalleyresort.com

Turf Valley Resort 2700 Turf Valley Road, Ellicott City, MD 21042

For more information on the conference, contact us by phone at +1 410 715 5292 or email us at microwt@aol.com

## Bits & Pieces -

Can you believe that in 2007 we gave away 452 Ground Track™ options worth a total of \$90,400, in celebration of our 2006 15th anniversary! Thank you for your patience! Due to an unusually large number of large orders, our production schedule filled very quickly this year, resulting in long lead times. We have taken steps to make production more efficient and expect to be back to an 8 week lead time by the beginning of 2009. Have you checked out our news widget on the homepage of our website, www.microwavetelemetry.com? Look there for latest updates on production news and events.

Our thanks to all of you who stopped by our booth at the Argos User's Conference in Annapolis, Maryland this past September. It was a pleasure meeting you all and hearing about your projects.